"AGM"

St Stephen's Rosslyn Hill 3rd March 2016





Annual General Meeting Agenda

Welcome

- Committee business minutes, account, committee election
- Overview of this year's activities
- Progress on the Neighbourhood Plan
- Conservation area review
- Neighbourhood Planning the London perspective
- Projects Pubs, CIL, Pollution Study, Natural Environment
- Q&A



Annual General Meeting

Accounts

Income 2015/2016

Grant (from Locality)* £1695

Expenditures

AGM £100

Net income £1595

*Grant to pay for web services, consultation on 1st draft and AGM to be paid in next 3 months.



Annual General Meeting Committee nominees

- ☐ Janine Griffis, Chair
- David Castle, Vice Chair
- ☐ Stephen Taylor, Secretary
- ☐ Alex Nicoll, Communications
- ☐ Stuart Flude, Treasurer
- □ Linda Chung
- □ Oliver Froment
- □ Vicki Harding
- □ Andrew Haslam-Jones
- Sowmya Parthasarathy
- Melissa Remus Elliot
- Ben van Bruggen
- ☐ Clyde Whittacker
- □ Jeremy Wootliff



Activities March 2015 – March 2016

Work on Plan

Gathered evidence, drafted & revised, character assessments

Conservation Area

Volunteers helped revise area assessments

CIL priorities

Collated shortlist with local groups, consulted membership

Pollution Study

Volunteers put up diffusion tubes, analyse results

Nature Study

-- Volunteers collected data on trees, birds and bats

ACV Campaign

Successfully applied for 3 pubs and Keats Library



Hampstead Neighbourhood Forum Vision

To conserve and foster Hampstead's charm and liveability; by protecting the distinctive character of buildings and open spaces, the Heath, healthy living, community spirit and the local economy.

Neighbourhood plan

The process of drafting

Aims & Objectives

Supported by Evidence

Meets Basic Conditions

Adds Value

Our Policies

Hampstead Neighbourhood Plan Character Assessments

Character Area 1: Village core

Character Area 2: Outer village

Character Area 3: 19th century expansion

Character Area 4: Outlying areas

Character Area 5: The Heath



Hampstead Neighbourhood Plan Character Assessments















Neighbourhood Plan Next steps

1. Agree the area of your plan and who will produce it with your local authority

2. Ask people about the issues they would like to see addressed

3. Produce a draft plan for public consultation with evidence to back your policies

4. Submit your final plan to the local authority

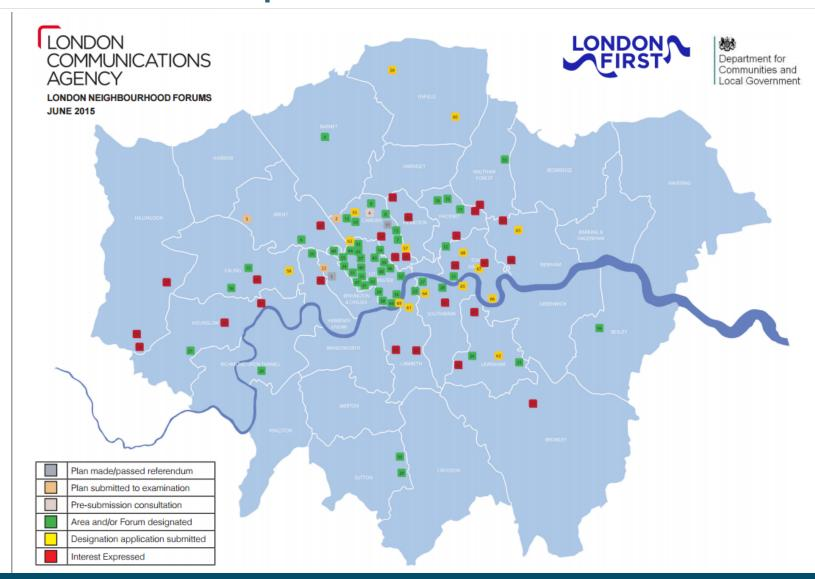
6. Win a referendum

Must meet the basic conditions:
Have regard to national and local policies
Based on up to date and robust evidence
Contributes to sustainable development

Where we are now



Neighbourhood Planning The London Perspective – Andrew Dismore



Hampstead Neighbourhood Forum GLA and neighbourhood planning

- Neighbourhood plans are expected to adhere to "view corridors" that protect the views of London landmarks
- Neighbourhood plans are expected to support the mayor's affordable housing targets.
- The GLA expect Neighbourhood plans to promote and support social housing schemes in their area.

The way forward?

- November 2014 Assembly Planning Committee report "Localism in London

 What's the Story?"
- A network of professionals could assist
- GLA could host network and act as a clearinghouse for best practice



Hampstead Neighbourhood Forum Review of Conservation Area Statements

Adopted in October 2001 and currently under review:

Hampstead Conservation Area Statement

South Hill Park Estate Conservation Area Statement

Also partly in Plan area:

Fitzjohn's Netherhall Conservation Area Statement, 2001 Mansfield Conservation Area Appraisal and Management Plan, 2008

Hampstead Neighbourhood Forum Protecting: Assets of Community Value

Successfully nominated:

- The Duke of Hamilton
- The Holly Bush
- The King William IV
- The Keats Community Library



Nominated, awaiting decision:

- The Horseshoe
- Pentameters Theatre
- The Wells



ACV designation gives communities an opportunity to bid for asset

Projects: Community Infrastructure Levy

CIL: A tax on development to support local infrastructure projects

You voted



You voted



Keats Library books/materials
Burgh House repairs

Trees for Flask Walk/H'stead Grove

Holly Hill improvements

Henderson Court café

Bat & bird survey

New lighting, South End Green

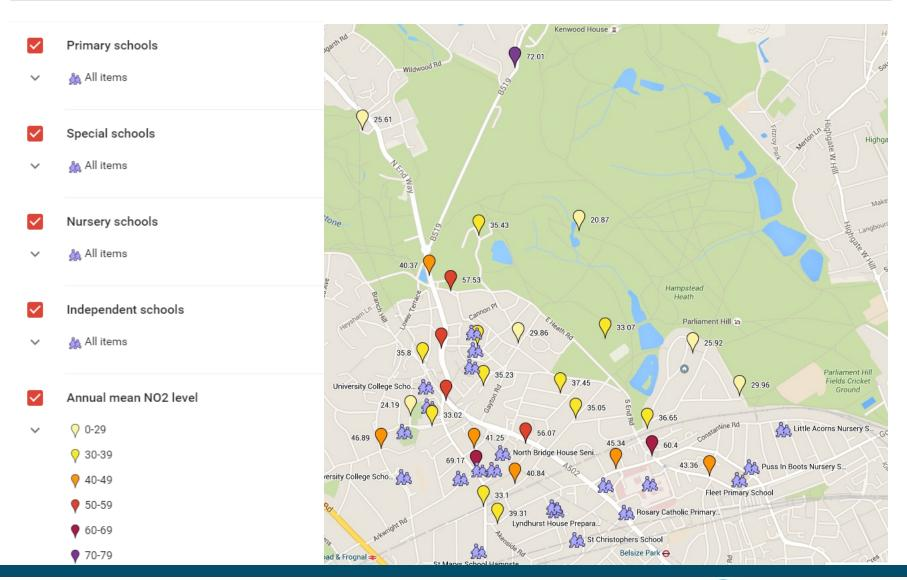
Festive lighting in High St

Park & Ride Shuttle

Decorative lighting in High St

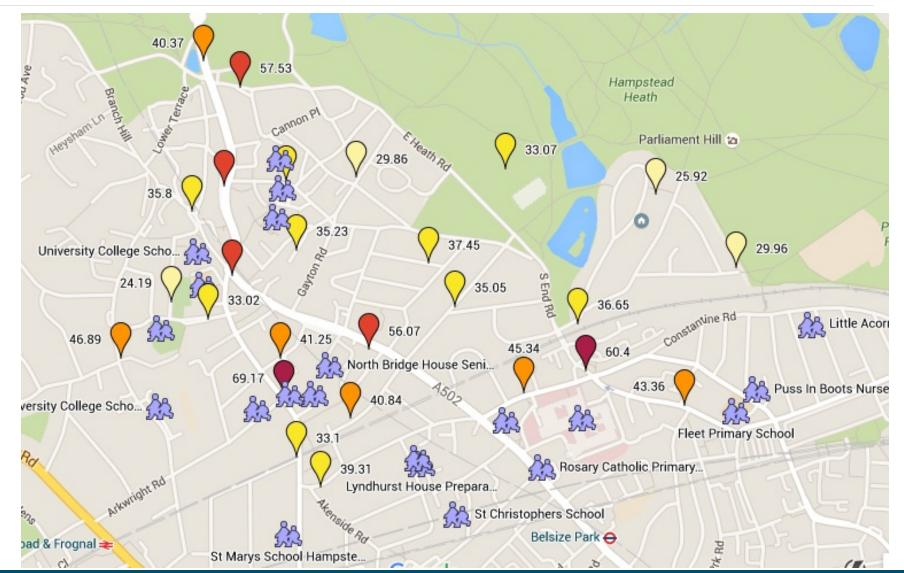
Pelican to zebra Xing

Projects: Air Quality Study



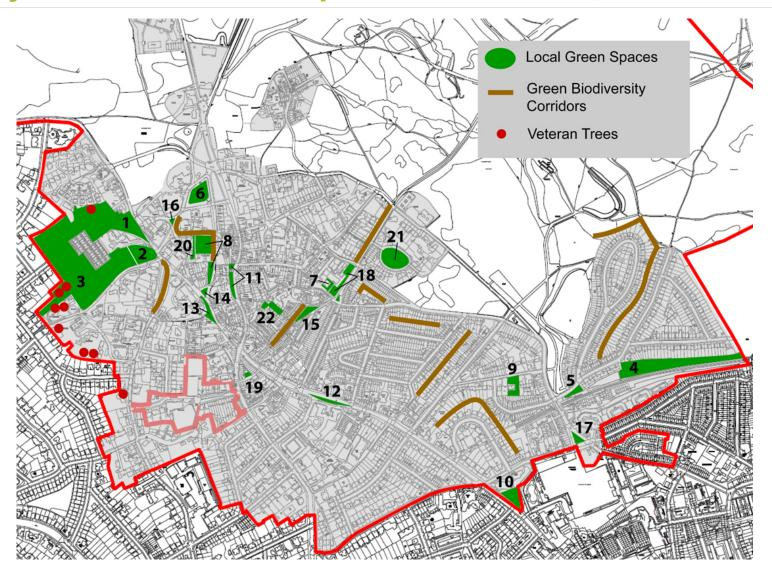


Projects: Air Quality Study





Projects: Local Green Spaces & Corridors, Veteran Trees




Projects: Veteran trees





Veteran trees can still be found in rear gardens





We believe there are more yet to be found

Projects: Leafy Hampstead













Projects: Local trees important to your neighbourhood









Projects: How you can help

- Noting the important trees in your road. Gathering
 - o photographs,
 - interesting or historical features of these trees and
 - the level of local support they receive.
- Leadership in organising surveys.
- Basic computer skills: 'Mapping' our important trees and noting information about them onto a database: forming a 'local tree list'.
- Searching old maps and pictures for water courses, ponds, wells & tree lines.
- Collecting the results of borehole studies: better understand the hydrogeology in our area and its interaction with trees and buildings.



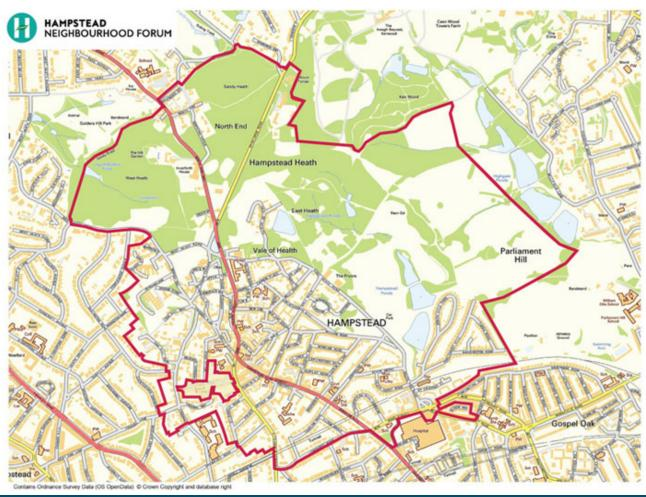
Thank you

- St Stephen's Rosslyn Hill Committee
 - Janine Griffis, David Castle, Stephen Taylor, Alex Nicoll, Stuart Flude, Bob Buhr, Linda Chung, Andrew Haslam-Jones, Vicki Harding, Eileen Nielsen, Sowmya Parthasarathy, Fiona Reeve, Melissa Remus Elliot, Ben van Bruggen, Jeremy Wootliff, Councillors Siobhan Baillie, Theo Blackwell, Tom Currie, Stephen Stark
- Advisers
 - Carissa Bub, Linda Chung, Dr Michael de Freitas, Andrew Dismore, Oliver Froment, Renata Giacobazzi, Andrew Haslam-Jones, Martin Humphery, Peter Kohl, Andrew Parkinson, Redmond Szell
- Database coordinator
 - John Graham
- Gustavo Hinestrova who helped with our air quality project
- And all our many volunteers



Area map

The outline around Church Row and Perrins Walk represents a separate neighbourhood forum.





Thank you

www.hampsteadforum.org



